

***** FINNEY & GRAY COUNTIES U.S. 50/400 FOUR-LANE EXPRESSWAY



PROJECT OVERVIEW

The U.S. 50/400 expansion in Finney and Gray counties includes four projects: 1, 2, 3 and 4 on the map below. This 21-mile, four-lane expansion spans from Aerodrome Road in Finney county to Cimarron in Gray county.

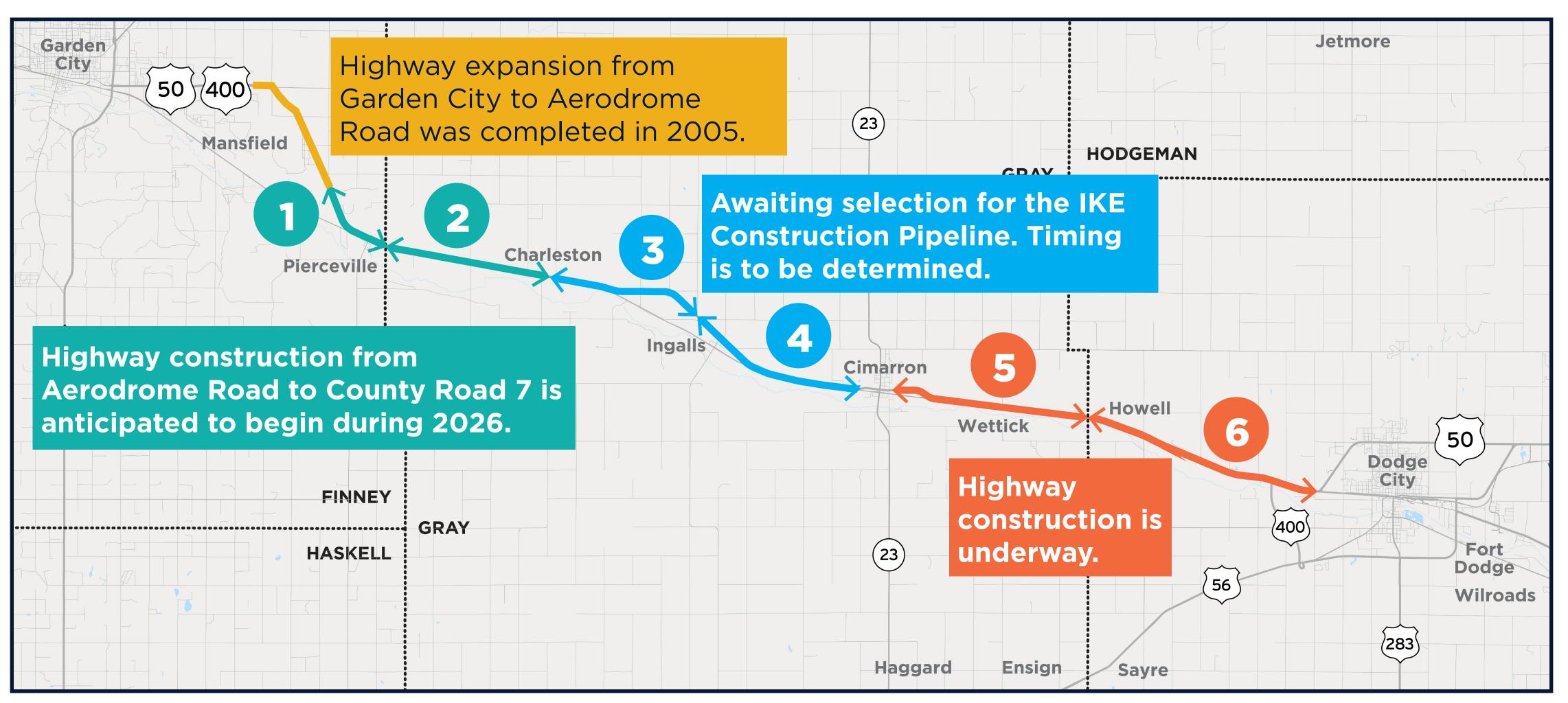
These projects were selected for the IKE Development Pipeline in 2023 and are currently nearing completion of the preliminary design phase. Projects 1 and 2 were selected for the IKE Construction Pipeline in Sept. 2023 and construction is anticipated to begin in 2026. Projects 3 and 4 are currently awaiting selection for the IKE Construction Pipeline when a construction date will be provided.

Expressway projects 5 and 6 on the map below were part of the previous T-WORKS Program and construction is well underway.



KDOT is advancing the U.S. 50/400 expansion project to meet goals established by the The Eisenhower Legacy Transportation Program (IKE), which is a roughly \$10 billion investment in the future of Kansas. This program and the transportation improvements it will deliver play a key role in our state's economic recovery, putting Kansans to work and improving quality of life.

Project Area Map



- Anticipated schedule
- Preliminary plans (2022 2023)
- Right-of-way acquisition (2024 2025)
- Final plans (2023 - 2026)
- Contractor selected (2026)

- U.S. 50/400, from Aerodrome Road east to Finney/Gray county line 3.2 miles (KA-6023-01)
- U.S. 50/400, from Finney/Gray county line east to CR 7 in Gray county 6.0 miles (KA-6024-01)
- U.S. 50/400, from CR 7 to CR 12 in Gray county
 5.4 miles (KA-6025-01)
- U.S. 50/400, from CR 12 to Cimarron west city limits in Gray county
 6.5 miles (KA-6026-01)
- U.S. 50/400, reconstruct to fourlane expressway in Gray county (KA-2383-01)
- U.S. 50/400, reconstruct to fourlane expressway in Ford county (KA-2384-01)

FINNEY & GRAY COUNTIES U.S. 50/400 FOUR-LANE EXPRESSWAY



EXPRESSWAY EXPANSION GOALS

The goals of the U.S. 50/400 expressway expansion project include:

- Enhancing safety and connectivity
- Improving truck freight mobility
- Promoting long-term regional economic growth
- 70 mph corridor at completion

FOCUS ON SAFETY

KDOT is taking a coordinated and informed approach to reducing highway fatalities and serious injuries on all public roads. As part of its Strategic Highway Safety Plan and Safe System Approach. Improvements for the new U.S. 50/400 expressway will include:



- Divided, grass median
- Wider shoulders, flatter slopes
- Additional lanes
- Dedicated left and right turn lanes
- Access management
- Consolidate at-grade RR crossings
- Innovative intersections



Reduce risk for roll over

Safer passing maneuvers

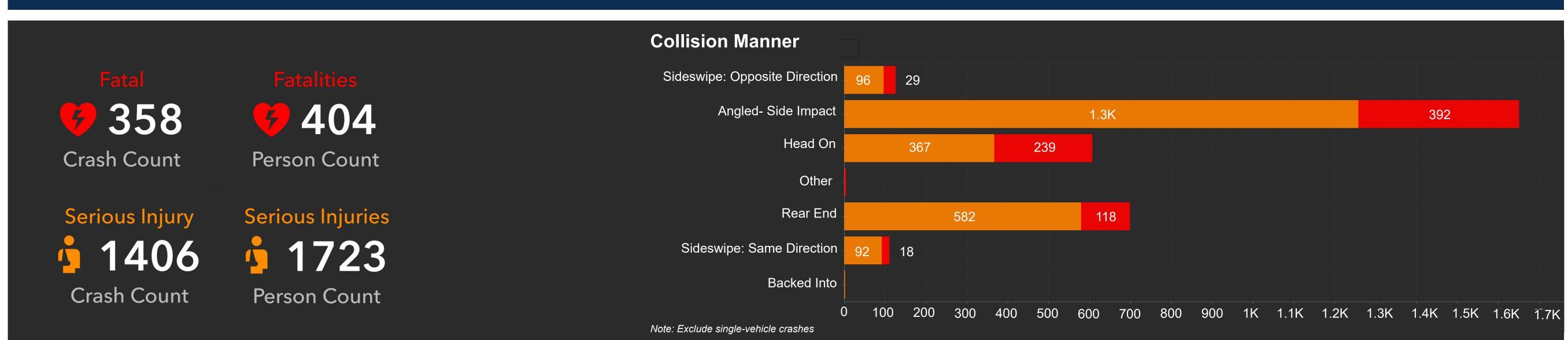
Reduce risk for rear-end collisions

Minimize turning conflicts

Reduce risks at crossings

Reduce risk for side-impact collisions

2022 Kansas crash summary dashboard statewide



Source: Summary Dashboard. Drive to Zero Crash Data Dashboard. https://storymaps.arcgis.com/stories/01b8e784d1634e94b84ea0df67b8aea4.



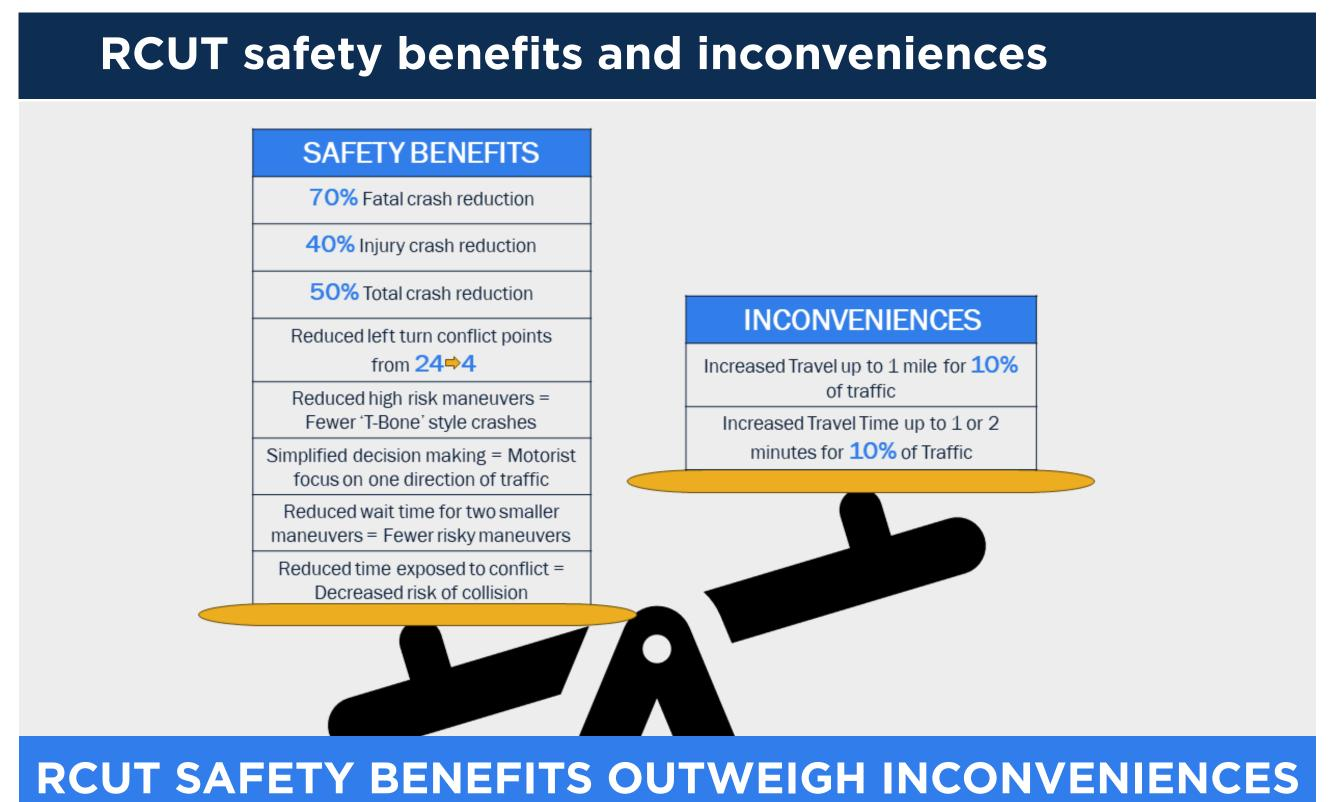
FINNEY & GRAY COUNTIES U.S. 50/400 FOUR-LANE EXPRESSWAY

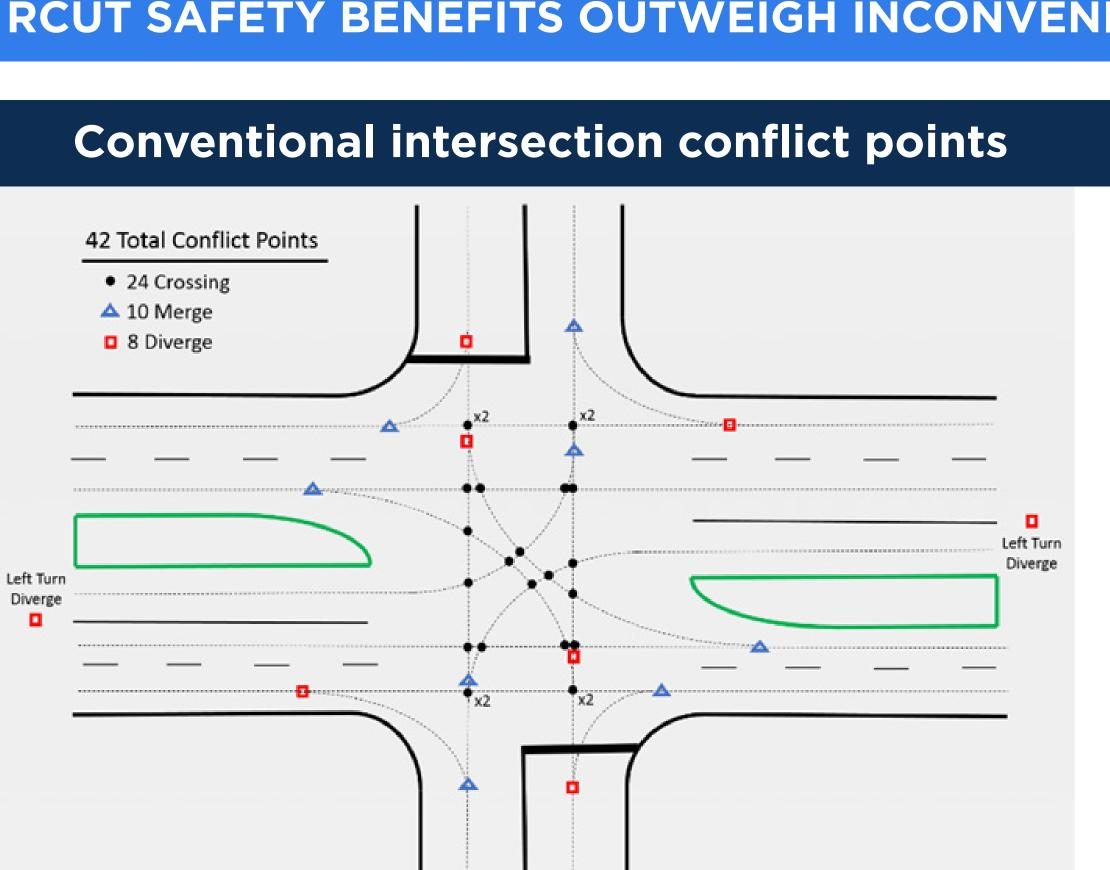


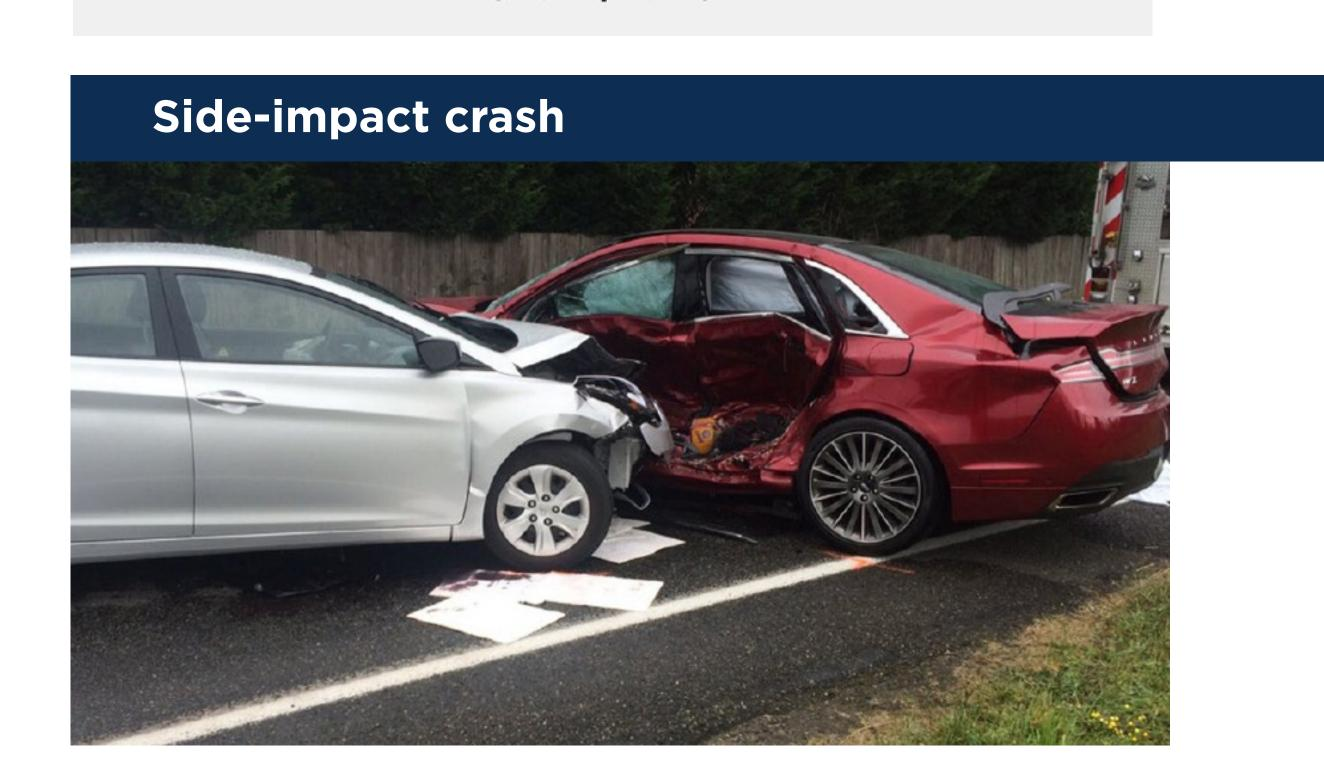
RCUT RESTRICTED CROSSING U-TURN

Left turns are among the most dangerous movements motorists make at intersections. To improve safety, KDOT is proposing an alternative layout at select intersections along the U.S. 50/400 corridor: a Restricted Crossing U-Turn (RCUT).

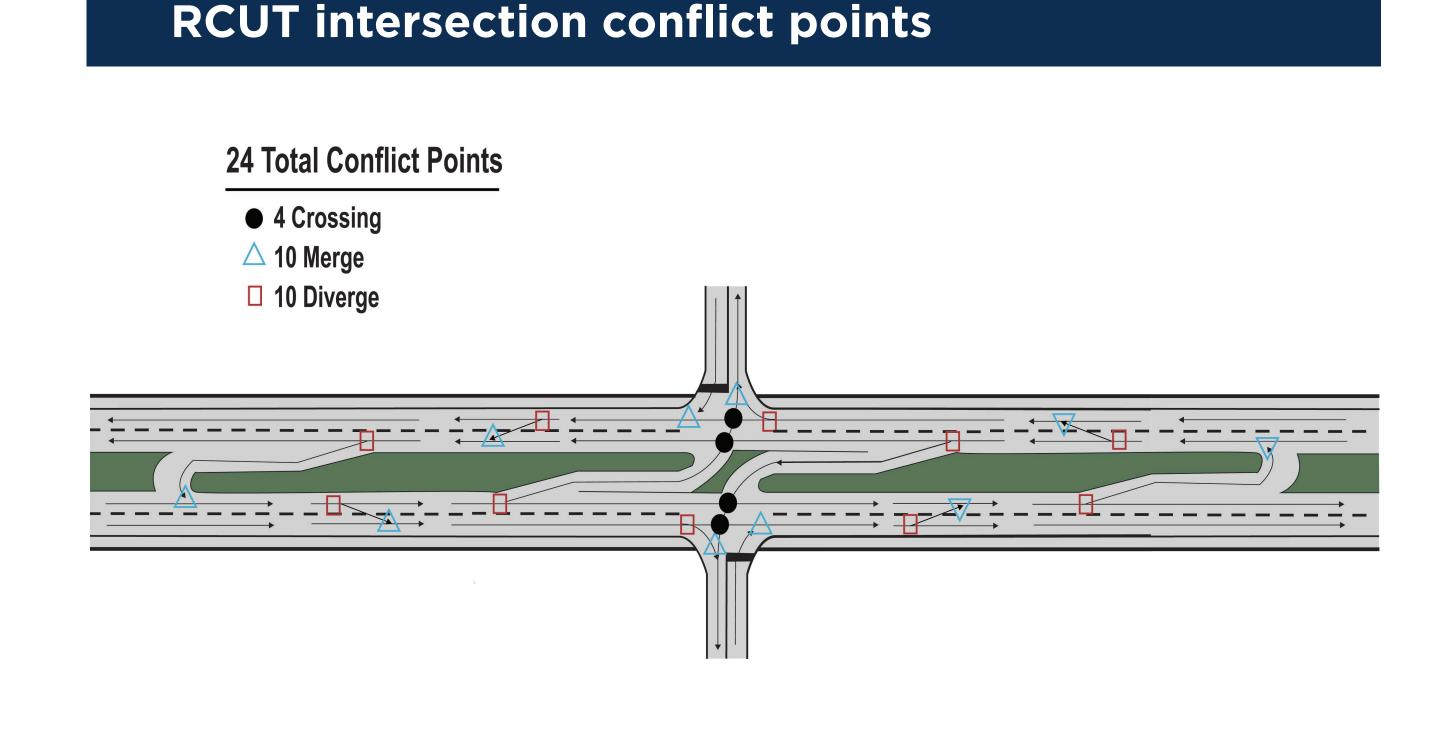
It reduces expected crashes and severity by modifying how side road traffic crosses or turns left at the highway. The RCUT does not change any of the movements that are possible from the major road.







1) Motorist traveling north turns right merging with eastbound U.S. 50 traffic 2) Motorist performs u-turn merging with westbound U.S. 50 traffic 3a) Motorist changes lanes 3b) Motorist continues westbound or turns right to go northbound 3a 3b 2



| | Predicted 20-Year Crash Reductions at Proposed RCUTs | | |
|------------------------------------|--|------------------------|--------------------------|
| Intersections | Reduced Fatal/Injury | Reduced PDO Crashes | Reduced Total Crashes |
| 6 Rd E (Charleston) | 1.59 | 2.51 | 4.08 |
| 13 Rd/Main St (Ingalls) | 4.34 | 4.64 | 8.96 |
| M Rd/2 nd Ave (Ingalls) | 2.01 | 2.61 | 4.59 |
| Total | 7.94 | 9.76 | 17.63 |